2025 MOTD



MOTD • 22 • DEALS GAP, NC • 2025

Event Guide

Table of Contents

Page	2	Event Communications	
Page	3	Fontana Hours and Rec. Hall Map	
Page	4-5	Safety on the Dragon	
Page	5	Graham County Food Drive	
Page	6	Vendor, Sponsor & Volunteer Acknowledgements	
Page	7	Cabin Crawl Map	
Page	8	Daily Event Summary Page	
Page	9	Vendor Alley Map	
Page	10	Restaurant Guide	
Page	11	Emergency Info, History of MOTD and Fontana Village	
Page	12	Cherohala and Local Waterfalls	
Page	13	Area Maps	
Page	13-15	Fontana Village Maps	

EVENT COMMUNICATIONS

For general communications between everyone attending, please monitor channel 7 subchannel 21 on the FRS/GMRS radio. Please use this channel only to get in contact with other members of the group and refrain from playing music or having long conversations on 7-21. Doing so blocks the channel and prevents others from using it. In order to keep 7-21 clear for the group to use, it's best if you move your conversation to another channel instead of staying on 7-21. Below is a list of sub-channels for each local group attending.

```
13 Sub 20 ----- Midland MINI Motoring
   Sub 21 ----- MOTD Main Channel
21 Sub 7 ----- Alternate Drive Channel 14 Sub 7 ----- NEO MINIacs
9
   Sub
         9 ----- Barry of the Day (MOTD) 15 Sub 15 ----- Queen City Coopers
                                        16 Sub 10 ----- Hampton Rd MINI Club
   Sub 15 ----- Philly MINI
2
                                        17 Sub
                                                 1 ----- Upstatesminis - SC
3
   Sub
         8 ----- MINI Skirts
                                        17 Sub 21 ----- Mid-South MINIacs
4
         9 ----- SWFL MINIacs
   Sub
                                        18 Sub 21 ----- Kansas City MINI Enthusiasts
   Sub 21 ----- Tallahassee MINI
                                                 9 ----- Bluegrass MINIs
                                        19 Sub
6
  Sub 21 ----- Michigan MINI
                                        20 Sub 20 ----- Tar Heel MINIs
8
   Sub 11 ----- Daytona Area MM
                                        20 Sub 21 ----- "Drive and Eat"
10 Sub 4 ----- Sunshine MINIs
                                        21 Sub
                                                 0 ----- Appalachain Mtn MINIs
10 Sub 11 ----- CarlisleMINI
                                        21 Sub 21 ----- MINIs of Texas
11 Sub 11 ----- Mid-Ohio Motoring
                                        22 Sub 22 ----- DC Metro MINIs
12 Sub 14 ----- Mid TN MINIs
```

Fontana Hours

Due to Staffing Issues ALL HOURS are Subject to Change. Check Bulletin in General Store for up to date hours.

Fontana Lodging Check-Ins will be in the General Store MOTD Registration will be in the card room inside the Rec. Hall

(that is next to the bar in the Rec. Hall where the Group Dinners are Held)(see map below)

The Quill's Canteen will be open: Breakfast: 7:00 am - 10:00 am -- Daily

Lunch/Dinner: 11:00 am - 9:00 pm -- Daily

Pitstop Gas Station will be open**: Sun-Wed: 8:00 am - 6:00 pm

Thu-Sat 8:00 am - 8:00 pm

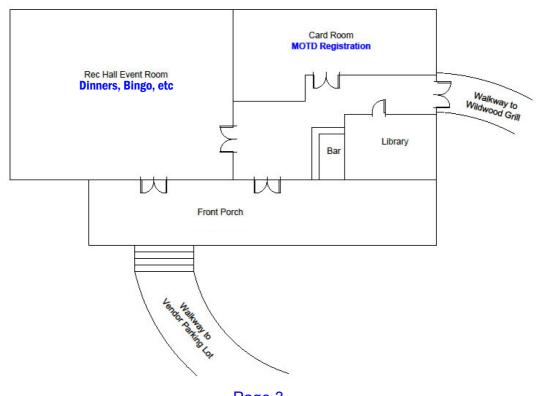
The General Store will be open: OPEN 24 / 7

**Pitt Stop Gas Station will serve BBQ and Hotdogs daily

Ice Cream Shop: T.B.D..

Car Wash Locations: General Store Parking Lot

Small Parking Lot Next to Putt Putt Course



Safety on the Dragon!

Written by and used with permission of Ron Johnson from tailofthedragon.com

Drive the Dragon at your skill level - don't try to push it or keep up with faster vehicles.

STAY IN YOUR LANE, cutting the corners and taking chances that might appear "fun" while sitting in your easy chair, BEWARE, this style of driving the Dragon can cost you dearly. The challenge of the Dragon is to take the many curves in the best line possible inside your lane.

Do NOT sightsee. The Dragon is to drive, not to watch sights. On many runs I don't even see what is on the side of the road. I'm watching the roadway way ahead.

Look far ahead at the road, curves, bushes, other vehicles, etc. If you haven't seen the hazards right in front of you, you are going to hit them anyway, so you might as well pay attention to what you have time to avoid.

We have seen deer, bear, turkeys, and wild boar on the roadway. Be ready to brake and slow down When we say brake we DO NOT mean slamming on the brakes. That will get you turned around in a hurry and it's no fun looking at where you've been at any speed.

Maintain a "safe zone". Keep a safe distance between you and the vehicle ahead of you. Watch your rear view mirrors for faster vehicles. If you see a faster rider/driver coming up behind you, pull over to the right of your lane, slow down a little, and wave them around. It's much safer to let a faster vehicle go around you than to try to outrun them. NEVER stay left trying to keep someone from passing you. NEVER pull off the road onto the shoulder unless it is at one of the pull-off parking areas. It may be illegal to pass on the Dragon, but I'll let a faster vehicle get around me to protect my safe zone.

There will always be faster drivers than you. Don't try to be the King of the Dragon. Drive the Dragon many times before trying to challenge it. Even then you still need to respect it at all times.

DO NOT STAND ON THE BRAKES if you see danger ahead. You are much better off to tap the brakes and maintain control. Some 90% of the accidents on the Dragon are due to speed and then over braking. If you see another vehicle coming at you in your lane, hug the white line in your lane. In all likelihood you can avoid trucks and trailers if you stay alert and watch ahead.

DO NOT be spooked by other vehicles. DO NOT make sudden avoidance moves. You might have to adjust your line to avoid a car, truck, or bike, but DO NOT lay on the brakes or turn off the roadway suddenly unless that is the only out you have. Motorcycles might dent your car, but that is better than going off the bank and hitting a tree sideways. If a cycle is in your lane, that is their mistake and problem, don't let them force you into a worse situation for yourself.

Trucks are usually traveling at a very slow speed and you should have time to stop and back-up if you see one coming at you and taking the whole corner. Watch for signals from drivers/riders coming at you. Many times they will escort a big truck over the Dragon and wave a warning to you to pull over. DO NOT ignore these warnings.

Safety on the Dragon! (continued)

Avoid driving hard on the Dragon in heavy traffic times. Weekends from 11 am to 5 pm are the busiest. These are the times to lay back and enjoy watching the "show" go by. The early mornings (before 11 am) and the late afternoons (after 5 pm) have the least traffic. Always stay 100% alert. You do not have the advantage of relaxing on the Dragon

Make sure your vehicle is mechanically sound and that your tires are good. Plan to make several runs, the first is always a nervous one then you can have fun on the second and third.

DO NOT over-use your brakes. Use your gears and DOWNSHIFT. A good Dragon driver WILL NOT use a lot of brakes.

Focus - do not daydream. Watch the road, your mirrors, and pay attention to other biker/car/trucks. 99% of the accidents on the Dragon come from the following:

Too much speed - Too much brakes - Inattentiveness - Driving above your abilities







Graham County Food Drive - Grace Place

Once again we will be reaching out to help support the local Graham County Food Pantry and give back to the local folks in the area. We have several incentives to get everyone involved: **Dontations at the the Registration Room**: We'll have various trinket to entice you donate in the registration room too.

Here is a list of items in need: (please check the expiration dates)

Tomato Paste

Oatmeal Cake Mix Cans of Tuna Fish Pop Tarts Soups **Brownie Mix** Cream of Mushroom Soup Peanut Butter Crackers) Sugar Cream of Chicken Soup Taco Seasoning Mix Rice Dawn Dish Detergant Sloppy Joe Mix **Spices** Gallon Zip Lock Bags Non-Stck Spray Rotel **Cooking Oils Canned Vegetables** Canned Fruit Spaghetti Sauce Large and XL Latex Gloves **Paper Towels Canned Tomatoes** Canned Food: Ravioli, Sausage, etc **Gravey Mix**

An event of this size does not happen by itself. It takes a coordinated effort from a lot of individuals and groups. So let's all thank the following contributors and supporters of the 2025 MINIs on the Dragon!!

2025 Vendors and Sponsors

129 Photos

Adam Popp

Al London (London

Mountain Home)

Brandy Brown

Cooper Cast

Craven Speed Crooked River (check)

Cycle & Balance Corp

DAMM

DC Metro MINIs

Detroit Tuned

Ela Shores Cabins

Emily Martian

Flow MINI of Winston

Adventures of a Car Girl

-MaeLynn Hill

MINI Coppers of Texas

MINI of Knoxville

MINI USA

MINIbee

NEO MINIacs

Open Road MINI Parts &

Service

Oz Potterv

Pat Wysor

Pete & Izzy Doty

Rick and Robin Culbertson

Roger Seeley

Scott Blaylock

Show Me Aerial Images

Simple Life Campground

Middle Tennessee MINI

SWFL MINIACS

Tallas MINIs

Chris & Betty Bowlings

The Cooper Cast

The Cooper Clan (check)

The MINI Vlog

Ultimate Driving Adventures

Upstate MINIs

Way Motor Works

Willmek MINI parts

2025 Event and Drive Volunteers

Aaron Granger

Adams & Madison Clan

Andrew Austin

Appalachian Mountain MINIs

Barry & Robin Patascher

Bill and Mary Lou Hightower

Bob Whitney

Brandy Brown

Chris & Betty Bowling

Chris & Laura Suich

Chris and Melissa Bastin

Colin Squire

Corey Brown

Cynthia Womble

Dallas

Donna Budlong

Greg & Jann Hamilton

Jack Rowland (MINIBee)

James Riedel

Janet Ford

Jason Hurdle - Xiek

Jay & Norma Jean Pecotte

Jeff Fllis

Jeff Goodman

Kim and Lee Outlaw

Leon & Mary Dixon

Mark & Michelle Chenot

Mason Hendricks

Michelle and Howie Rosenberg

Middle Tenn MINIs

Mike and Donna Smith

MINI Cooper of Texas

MINIs on 129

ODDJoB

PTR-Tres Amigos

Rachel Stanley

Roger Seeley

Ross Gobble

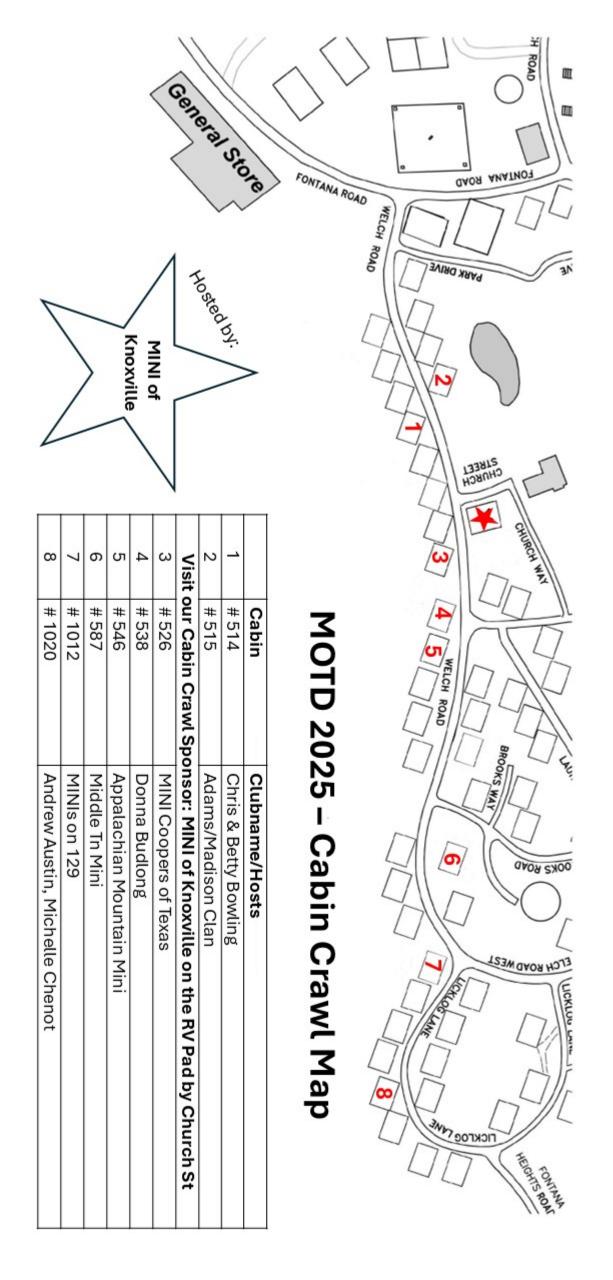
Rusty & Missy Swetz

Steve Queen

Tom Womble

Troy Wesson

Woody and Barbie Marshall



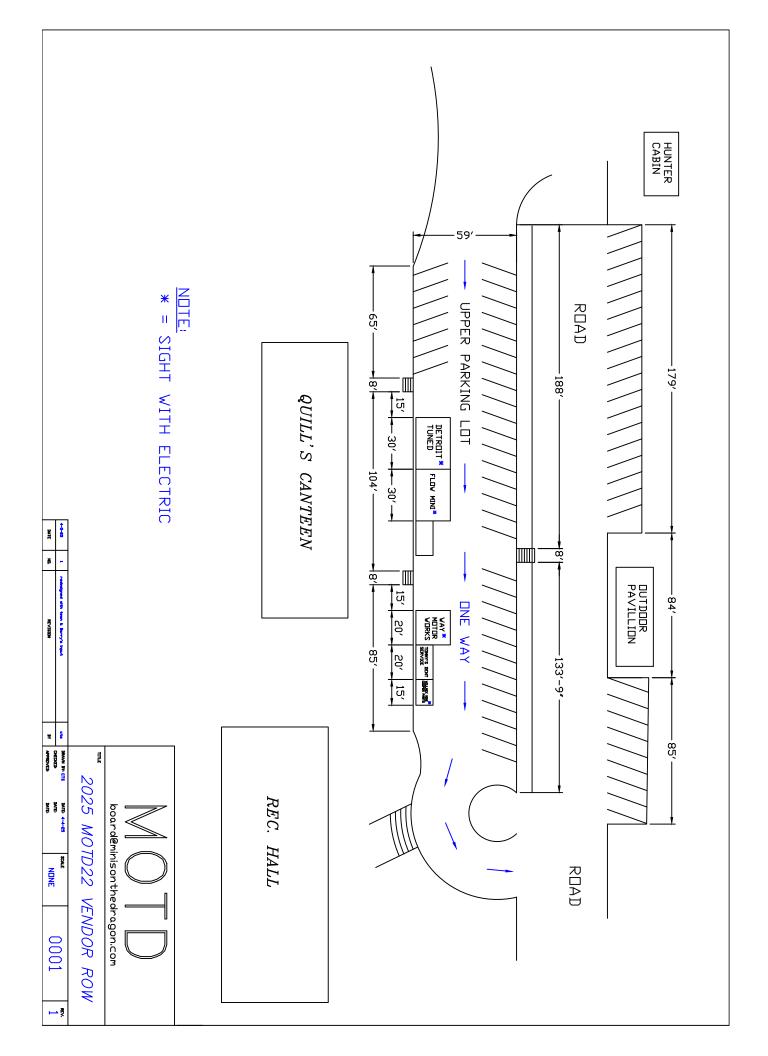
2025 MOTD Event Summary Page

Wednedsay - April 30th 2025 Friday - May 2nd 2025 6:00 am - 11:15 am Sunrise Drive Thru the Smokies 7:00 am - 12:00 pm Donut Run 8:00 am -9:00 am -2:30 pm Foothill Parkway Lunch Run 9:30 am **Dragon Parade** 9:15 am -2:45 pm Skyway Beach Run 8:45 am -2:30 pm Dragon Fire - Friday Run 10:00 am -9:00 am -10:00 pm **Registration Pick-Ups** 3:30 pm Deep Creek Waterfalls 10:45 am -2:15 pm Just-A Lunch 9:15 am -3:00 pm White Water Rafting 12:15 pm -The PittsBURGER Run 9:30 am -2:45 pm 4:15 pm Tsali Notch Vinyard 2:00 pm -4:00 pm **Dragon Safety** 10:00 am -3:30 pm Cherohala and Lunch 2:00 pm -**Registration Pick-Ups** 10:00 am -2:30 pm Abbey Road Run 4:00 pm 10:30 am -2:30 pm Lazy Hiker Brewery Welcome Dinner 6:00 pm -8:00 pm 10:30 am -**Snowbird Mount Lodge** 2:30 pm 7:30 pm -9:30 pm Music Under the Stars 11:00 am -4:00 pm Apple Pie Run 8:00 pm -9:30 pm Cigar Salon 11:30 am -3:45 pm Moonshine 28 to Franklin Thursday - May 1st 2025 3:00 pm -5:00 pm Pineapple Whip Run 6:00 pm -11:00 pm **Sunrise Drive** 3:30 pm -6:00 pm River's End Dinner 6:30 am -12:00 pm The Skillet Run 4:00 pm -5:00 pm MINI Say What Photo Shoot Cades Cove Run 7:00 am -3:00 pm 6:30 pm -9:30 pm Bingo 8:30 am -4:30 pm Foothills and Caverns Saturday - May 3rd 2025 Dragon Fire - Thursday Run 8:45 am -2:30 pm 7:45 am -4:00 pm Blimey's Tiny Tour of Terror 9:00 am -10:00 am Registration Pick-Ups 7:30 am -Spitfire's Roadstah Run 9:45 am 9:00 am -2:30 pm Cherohala and Lunch 9:00 am -10:00 am Registration Pick-Ups 9:15 am -6:15 pm Penitentiary and Triangle Lost Sea Adventure 9:30 am -10:30 am Panoramic Photo 9:30 am -5:00 pm 10:00 am -4:00 pm **Andrews Rail Tour** 10:30 am -2:00 pm **Draggin Dragons - Pine Cars** 9:45 pm -3:30 pm **Highlands Lunch** 11:00 am -Dragon City Pit Stop Lunch Run 2:30 pm 10:00 am -3:00 pm **Brewery Drive** 11:00 am -2:00 pm Ice Cream Run 11:00 am -10:15 pm -3:15 pm Lake's End and Wayah Bald 4:00 pm Road to Nowhere 2:00 pm -4:00 pm **Exhaust Sound Check** 1:00 pm -3:00 pm Wine and Painting Event 3:30 pm -6:00 pm River's End Dinner 2:00 pm -4:00 pm Car Show 6:00 pm -8:00 pm 6:00 pm -8:00 pm Farewell Dinner **Game Time** 6:00 pm -8:00 pm MINI Diecast Swap Page 8

MOTD Cabin Crawl

7:00 pm -

9:00 pm



MOTD Restaurant Guide

Wildwood Grill At Fontana	The Bistro at Fontana	T. Dubb's (take out)
Next to Rec. Hall	Located In main lodge	448 Rodney Orr Byp
Located at Fontana Village	Located at Fontana Village	Robbinsville, NC 28771
828-498-2211	828-498-2211	828-606-1807
Pacifico Mexican Rest.	Lynn's Place	Deals Gap Grill
429 Rodney Orr Byp.	237 . Main Street	17548 Tapoco Road
Robbinsville, NC	Robbinsville, NC 28771	Robbinsville, NC 28771
828-479-2431	828-479-9777	828-498-2231
Southern Gals Country Cooking	Pappa's Pizza	River's End
400 Rodney Orr Bypass	211 Tapoco Road	13077 hwy 19 west
Robbinsville, NC 28771	Robbinsville, NC 28771	Bryson City, NC 28713
828-479-9405	828-479-2431	828-488-2176
Dragon PittStop	Tapoco Lodge	Everett Street Dinner
4407 Calderwood Hwy	14981 Tapoco Road	126 Everett Street
Maryville, TN 37801	Robbinsville, NC 28771	Bryson City, NC
(865) 440-3951	828-498-2800	828-488-0123
Guayabitos Mexican Rest.	Nate and Nick's Pizza	Anthony's Rest. & Pizzeria
239 US-19 South	225 Everett Street	15 Depot St
Bryson City, NC	Bryson City, NC	Bryson City, NC 28713
828-488-1336	828-488-0500	828-488-8898
The High Test Deli	Bryson City Brewery	Jimmy Mac's Restaurant
145 Everett Street	234 Deep Creek Road	121 Main Street
Bryson City, NC	Bryson City, NC	Bryson City,NC 28713
828-488-1919	828-538-0085	828-488-4700
Pasqualino's Italian Rest	Vallarta Mexican Restaurant	Kosta's Greek Restaurant
25 Everett Street	165 Everett Street	489 Haywood Road
Bryson City, NC	Bryson City, NC	Dillsboro, NC
828-488-9555	828-488-3999	828-631-0777
Haywood Smokehouse	Foragers Canteern	The Iron Wok
403 Haywood Road	42 Depot Street	33 Rector Street
Dillsboro, NC	Dillsboro, NC	Bryson City, NC
828-631-9797	828-631-4114	828-488-9553

Note: There is a McDonalds, Wendy's, Huddle House and Subway in Downtown Robbinsville

EMERGENCY INFORMATION

If you have cell coverage call 911. If you don't not have cell coverage try to make your way to an establishment such as Fontana Village or Deals Gap Motorcycle Resort. Other helpful numbers:

Cheoah Ranger Station - NC 828-479-6431 1133 Massey Branch Road - Robbinsville - NC - 28771 Tellico Ranger Station - TN 423-253-2520 250 Ranger Station Road - Tellico Plains - TN - 37385

Graham County Sheriff - NC 828-479-3352 Monroe Sheriff Dept- TN 423-442-3911

There is also a TVA Police station located at the top of the Fontana Dam near the Visitor's Center. The closest hospital is the Swain County in Bryson City. As a reminder, none of the drives are a race. Please drive safely, obey all traffic laws, and stay alert for changing road conditions.

History of MINIs on the Dragon

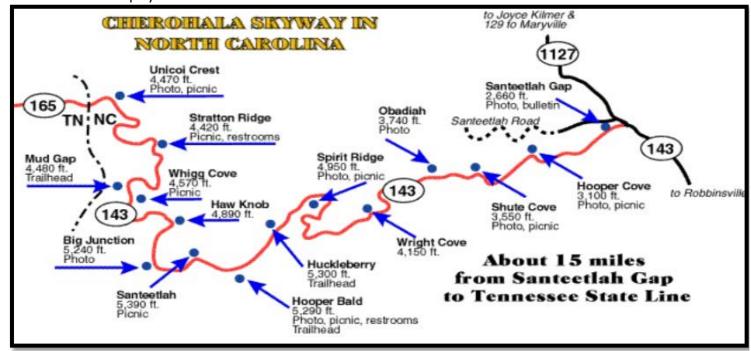
In May of 2003, the first group of Miniacs went to conquer the Dragon. Sixty cars in number and strong in spirit the first Dragon slayers were excited to come back and tell the rest of the world of their adventure. It was this group who ordained that the first weekend in May, they would return, bringing as many MINI friends as possible. Each year since, the daily events and host have changed, but the essence of the event remains. MINIs, Twisties and Friends sharing the common bond of a fun car and a great road.

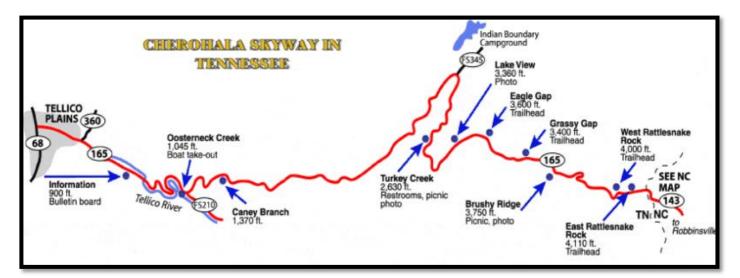
FONTANA VILLAGE RESORT

Fontana Village is exactly that: a village. It was originally built to house the workers building the nearby Fontana Dam in 1942. This small town contained everything needed to support the workers building the tallest dam on the East Coast: a general store, school, post office, hospital, church, even a police and fire department. As you travel around the resort you can see these buildings, some of which are still in use today. The dam was completed in 1945, and in 1947 the village was turned into the largest resort in the Smoky Mountains.

THE CHEROHALA SKYWAY

One of the region's more popular roads. Built along portions of a former Cherokee Indian trading route, this 40 mile road took over 30 years to build and cost \$100 million. Scenery along this route rivals the Blue Ridge Parkway and includes elevations up to 5,390 ft. Drive time can range from 90 miuntes to 2 hours depending on the number of stops you make.





Highlands and Waterfalls



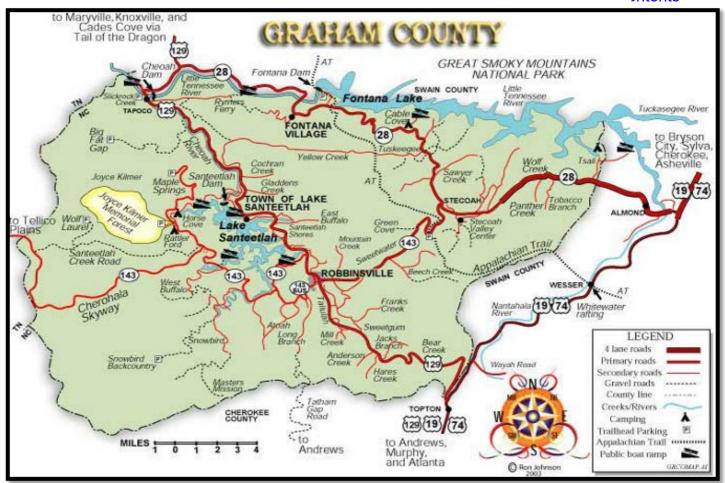
Bridal Veil Falls - 2.5 mi. east of Highlands on U.S. 64. Visible from the highway, which at one time routed traffic under the falls. Height 120 ft.

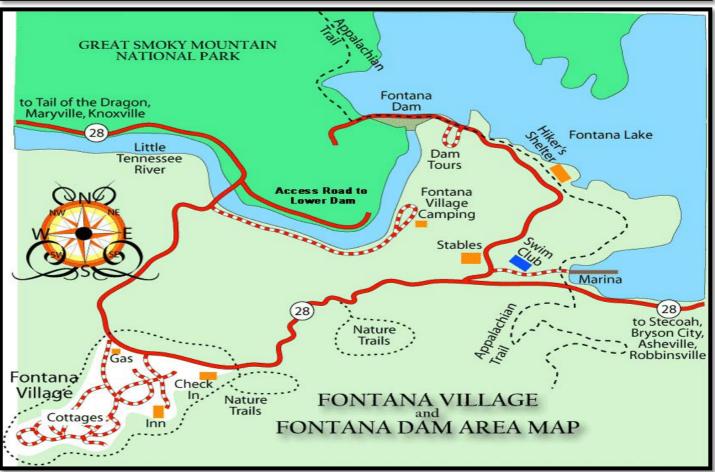
Cullasaja Falls - Visible from U.S. 64, in Cullasaja Gorge, 11 mi. east from Franklin, 9 mi. west from Highlands. Height 250 ft. Accessible by foot trail, a half-mile through steep, rough terrain.

Dry Falls - Located near U.S. 64, 3.5 mi. west from Highlands, 16.5 mi. east from Franklin. Paved walkway leads to falls from parking area. Walk underneath the 75 ft. falls.

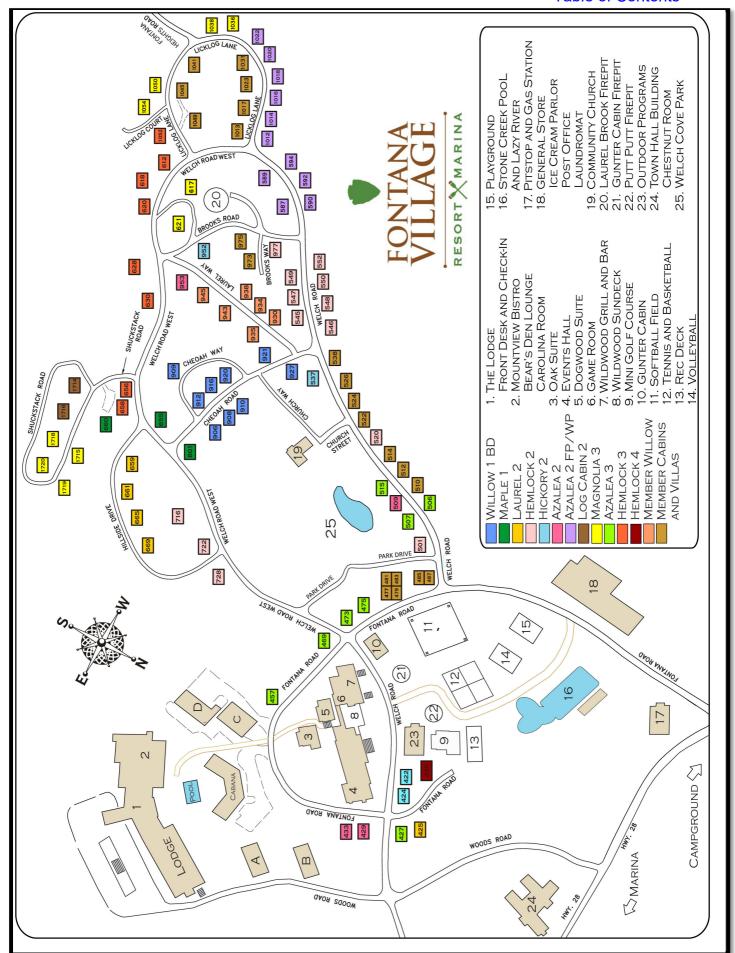
Glen Falls - From Highlands, travel 3 mi. south on NC 106. Turn left on U.S. Forest Service Rd. with "Glen Falls" marker. One-mile trail to falls is steep and rough. Consists of three large falls, each dropping approx. 60 feet.

Whitewater Falls - At 411 ft., the highest falls in Eastern America. From Cashiers, take U.S. 64 east, 10 mi. to "Whitewater Road." Falls are located 10 mi. south on Whitewater Rd., near the NC-SC state line.

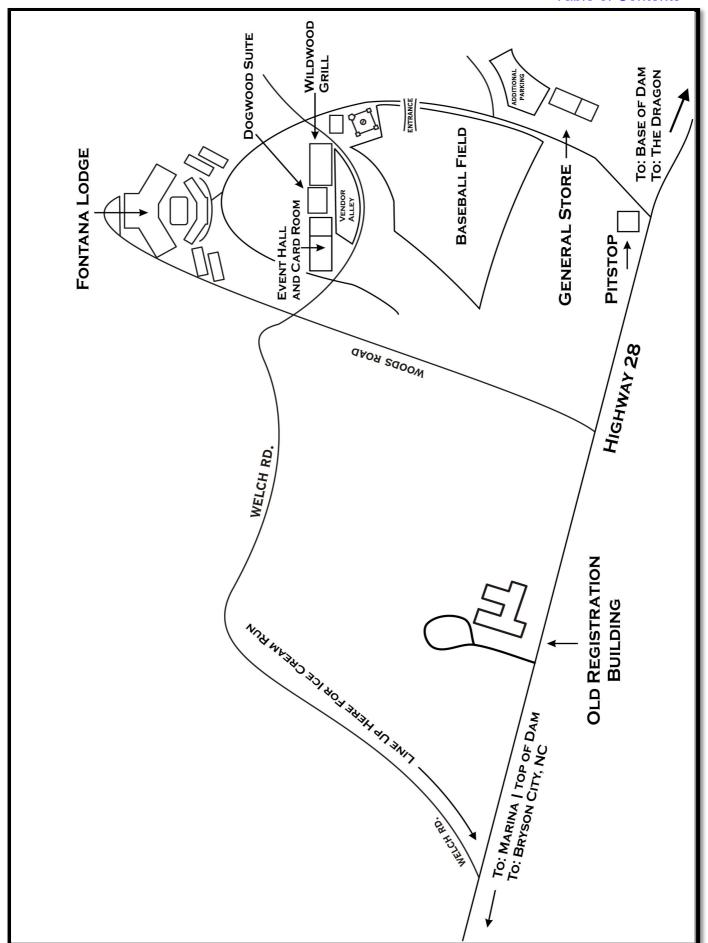




Page 1



Page 2



Page 21